PUBLIC INFORMATION MEETING

Champlain Parkway Burlington, Vermont

Environment

June 10, 2010



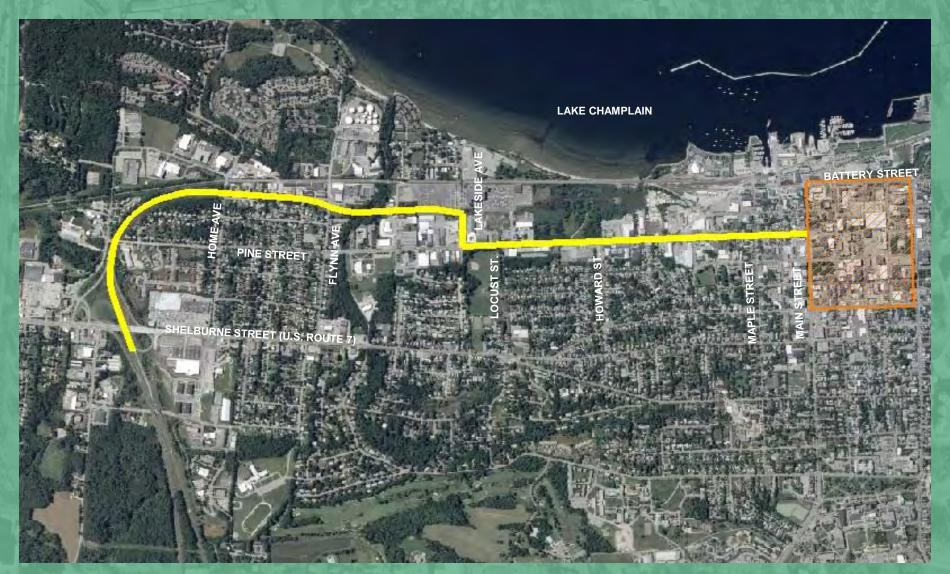








Champlain Parkway



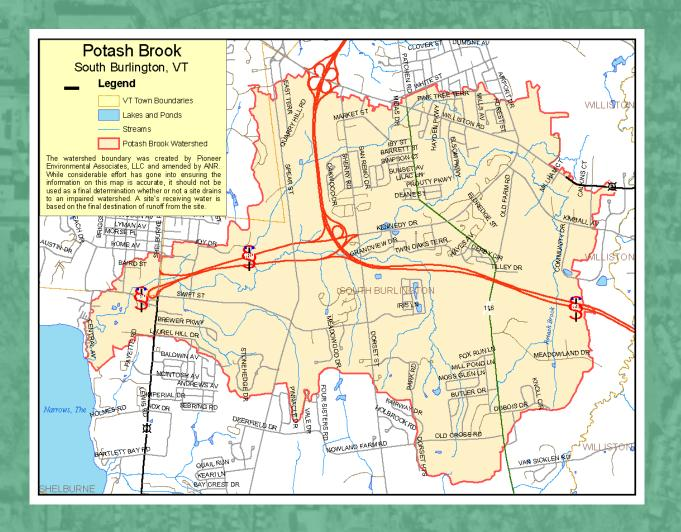


STORMWATER WATERSHEDS WITHIN THE CHAMPLAIN PARKWAY CORRIDOR

- Potash Brook Listed as Impaired on 303(d) list
- Englesby Brook Listed as Impaired on 303(d) list
- Oakledge Tributary
- Barge Canal/Lake Champlain
- Burlington Main Wastewater Treatment Plant



Potash Brook Watershed





Improvements within Potash Brook Watershed



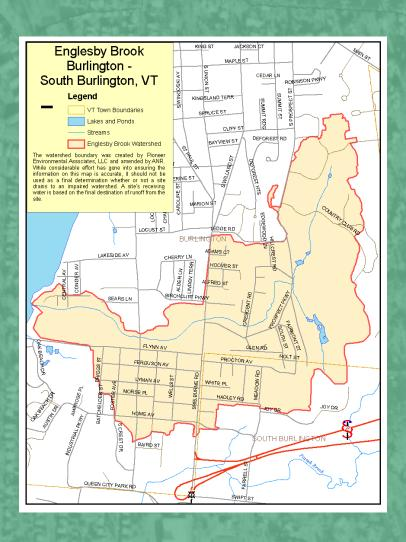


POTASH BROOK WATERSHED IMPACTS

- NET REDUCTION IN IMPERVIOUS SURFACE 0.66 ACRES
- ESTIMATED REDUCTION IN SEDIMENT LOAD TO POTASH BROOK = 300 Pounds/Year

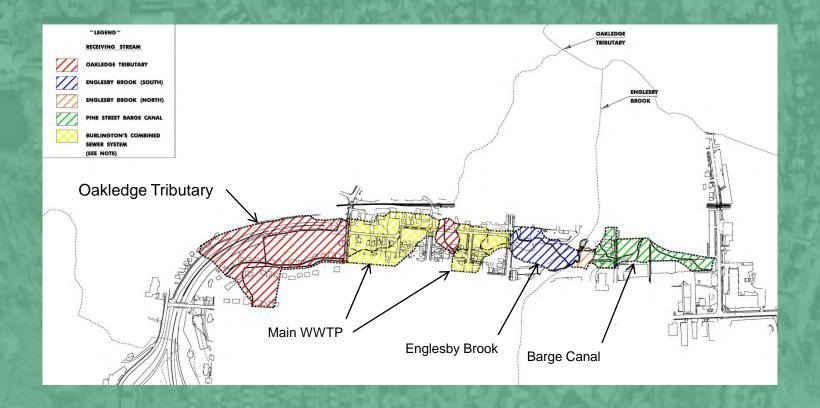


Englesby Brook Watershed



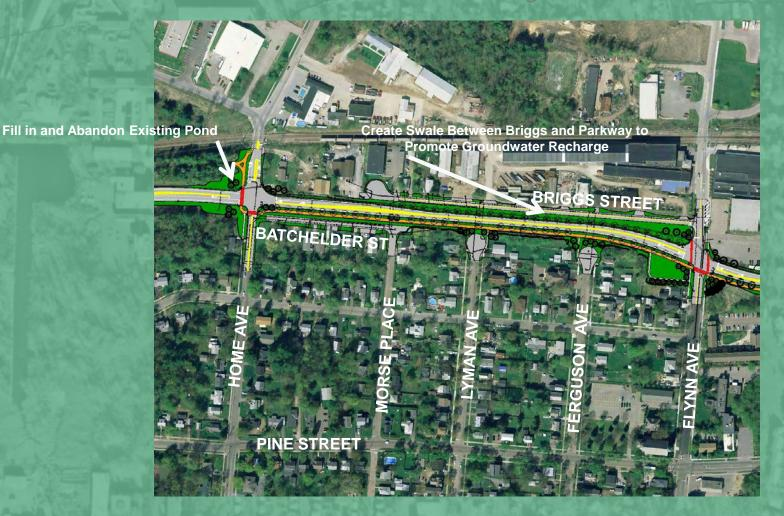


Existing Sub-Watersheds Pine Street to Lakeside Avenue



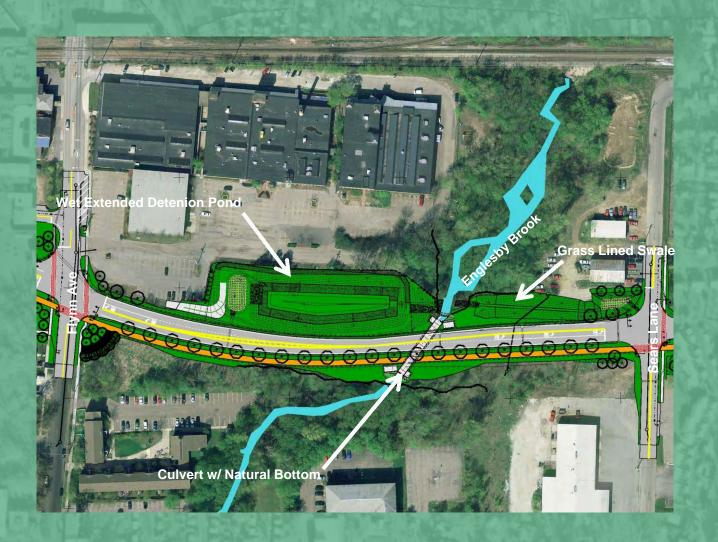


Stormwater Improvements Home Avenue to Flynn Avenue





Stormwater Treatment Systems - Englesby Brook





Hydrologic/Hydraulic Performance Wet Extended Detention Pond

Event		Pre-development Conditions			Post-development Conditions	
	Rainfall (inches)	Peak Runoff to Englesby Brook (cfs)	Peak Runoff to Oakledge Tributary (cfs)	Peak Discharge to Sewer (cfs)	Inflow (cfs)	Outflow (cfs)
Water Quality Storm (WQ _V)	0.9	N/A	N/A	N/A	11.08	0.78
Channel Protection Storm (Q ₁)	2.1	N/A	N/A	N/A	23.69	0.88
Overbank Flood Storm (Q ₁₀)	3.2	21.46	26.66	7.81	53.17	11.63



Hydrologic/Hydraulic Performance Grass Lined Swale

Event		Pre-development	Post-development		
	Rainfall (inches)	Peak Runoff to Englesby Brook (cfs)	Inflow (cfs)	Outflow (cfs)	
Water Quality Storm (WQ _v)	0.9	N/A	2.21	1.70	
Channel Protection Storm (Q ₁)	2.1	N/A	4.85	4.03	
Overbank Flood Storm (Q ₁₀)	3.2	0.34	8.71	7.57	



Combined Performance of Wet Extended Basin and Swale

Event		Pre-development	Post-development
	Rainfall (inches)	nches) Peak Runoff to Englesby Brook (cfs)	Outflow (cfs)
Overbank Flood Storm (Q ₁₀)	3.2	21.70	12.45



Estimated Sediment Loadings to Blanchard Beach

Receiving Stream		Pre-development Sediment Loading (Ibs/year)	Post-development Sediment Loading to STP (Ibs/year)	Post-development Sediment Loading from STP (lbs/year)
"Oakledge Tributary"		2,515	0	0
Englashy Drask	(Pre-devel.)	1,234		
Englesby Brook	(Post-devel.)		7,915	1,583
Total Loading at Blanchard Beach		3,749		1,583

Reduction at Blanchard Beach 3,749 – 1,583 = 2,166 lbs/yr However, Hannaford Decision says – No Net load Increase to Englesby Brook (1,583 > 1,234) or 349 additional lbs/yr. So Project Needed an Additional Offset



Offset Improvement at Flynn Ave Co-op Foster Street Outfall





Sediment Load Summary

- Englesby Watershed Restoration Plan Prepared by the Center for Watershed
 Protection Estimates 3,766 lbs/yr from Foster Street Outfall
- New Sediment Removal Device will remove 80% = 3,013 lbs/yr
- Englesby Brook will see a net reduction of 3,013 349 = 2,664 lbs/yr
- Blanchard Beach will see a net reduction of 2,664 + 2,166 = 4,829 lbs/yr



Lakeside Avenue Sand Filter





Lakeside Sand Filter Performance

Hydrology and Hydraulic Performance

Event	Rainfall	Pre- development	Post-development			
	(inches)	Peak Runoff to Barge Canal (cfs)	Peak Runoff From Site (cfs)	Inflow (cfs)	Outflow (cfs)	Peak Outflow to (cfs)
Water Quality Storm (WQ _v)	0.9	N/A	1.35	1.35	0.04	0.04
Channel Protection Storm (Q ₁)	2.1	N/A	2.70	1.92	0.23	0.82
Overbank Flood Storm (Q ₁₀)	3.2	13.85	5.93	2.86	1.42	3.27

Sediment Performance

Receiving Stream	Pre- development Sediment Loading (lbs/year)	Post-development Sediment Loading to STP (lbs/year)	Post-development Sediment Loading from STP (lbs/year)
Pine Street Barge Canal	1,559	1,073	215



Wetlands

Functions and Values of Wetlands

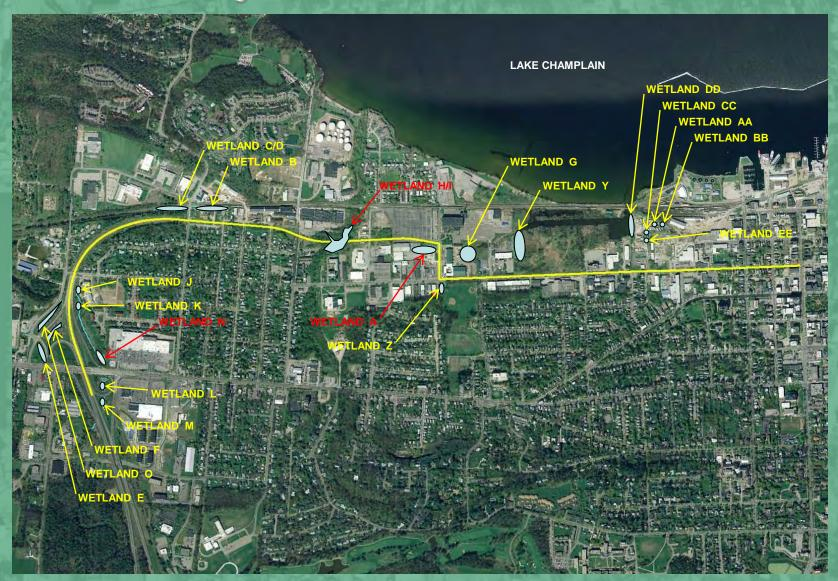
- Surface and groundwater quality
- Flood water storage
- Fish and wildlife habitat
- Threatened and Endangered Species habitat
- Erosion control
- Open space and aesthetics
- Recreation
- Education

Vermont Wetland Rules

- Adopted by Water Resources Board to identify and protect functions and values of significant wetlands
- Establishes a 3-tier classification of wetlands
- Class One and Class Two wetlands are considered significant and are identified on National Wetland Inventory Maps
- Water Resources Board has determined that Class Three wetlands do not provide functions at a significant level



Project Delineated Wetlands





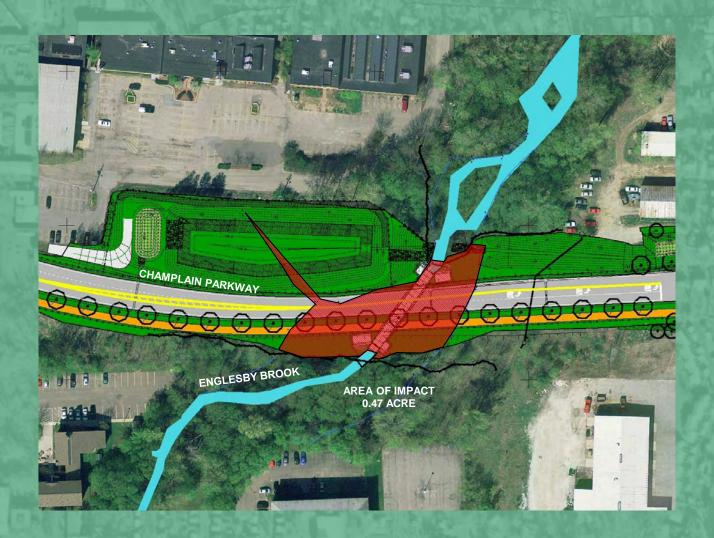
Champlain Parkway

Wetland N Impact





Champlain Parkway Wetland H/I Impact





Champlain Parkway

Wetland A Impact





Champlain Parkway Wetland Impacts

Wetland Area	Vermont Wetland Class	Approx. Wetland Size (acres)	Wetland Impact (acres)
Wetland A	III	0.190	0.190
Wetland B	III	0.012	0.000
Wetland C/D	III	0.138	0.000
Wetland E	III	0.145	0.000
Wetland F	III	0.320	0.000
Wetland G	II	N/A *	0.000
Wetland H/I	III	0.782 **	0.473
Wetland J	III	0.005	0.000
Wetland K	III	0.010	0.000
Wetland L	III	0.056	0.000
Wetland M	III	0.010	0.000
Wetland N	III	0.080	0.031
Wetland O	III	0.306	0.000
Wetland Y	п	0.467 ***	0.000
Wetland Z	III	0.049	0.000
Wetland AA	III	0.009	0.000
Wetland BB	III	0.013	0.000
Wetland CC	III	0.049	0.000
Wetland DD	п	***	0.000
Wetland EE	III	0.018	0.000
Total		2.593	0.694



Environmental Permits Needed

- Vermont General Permit USACOE Section 404 Procedures
 - Regulates placement of fill or dredged material into "waters of the U.S.", which includes all wetlands in Vermont
- Section 401 Water Quality Certification VANR
 - Ensures Vermont water quality standards are not violated by activities within the waters of the U.S.
- Construction General Permit 3-9020 (2006) for Stormwater Runoff from Construction Sites – VANR
- Act 250
- Stormwater Discharge
 - VANR has approved a permit for the project from the US Route 7 Interchange to Lakeside Avenue
 - Additional permit may be needed for Lakeside Avenue to Main Street
- Water Supply Permit to Construct
- Water Supply Wastewater Disposal



Project Information

Contact:



Burlington Department of Public Works 645 Pine Street Burlington, Vermont 05401 (802) 863-9094

Websites: www.dpw.ci.burlington.vt.us

www.champlainparkway.com



Information Booths

- Mobility
- Environment
- Neighborhoods/Community
- Economic Development

